Pop-Facts® Demographics | Population & Race



Trade Area: 825 Woodland Circle - 10 mi.

POPULATION

110,925

HOUSEHOLDS

40,890

ETHNICITY

4.1%

Hispanic/Latino

HISPANIC ORIGIN*



54.6% Index:90

Mexican

HOME LANGUAGE*

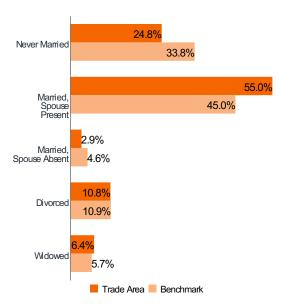


96.5%

Index:123

Only English

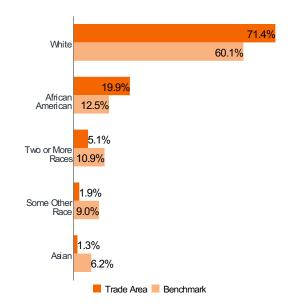
MARITAL STATUS



POPULATION BY AGE

Age	Count	%	Index
0 - 4	6,640	6.0	103
5 - 9	6,899	6.2	104
10 - 14	7,228	6.5	105
15 - 17	4,265	3.8	100
18 - 20	3,827	3.5	85
21 - 24	4,949	4.5	86
25 - 34	14,416	13.0	97
35 - 44	14,349	12.9	100
45 - 54	14,470	13.0	108
55 - 64	14,506	13.1	103
65 - 74	12,080	10.9	102
75 - 84	5,438	4.9	94
85+	1,858	1.7	81

POPULATION BY RACE**



Benchmark:USA

© 2023 Claritas, LLC. All rights reserved. Source: ©Claritas, LLC 2023. (https://claritas.easpotlight.com/Spotlight/About/3/2023)

Index Colors:	<80	80 - 110	110+

^{*}Top variable chosen from percent composition ranking

^{**}Top 5 variables chosen from percent composition ranking

Pop-Facts® Demographics | Housing & Household



Trade Area: 825 Woodland Circle - 10 mi. Population: 110,925 | Households: 40,890

MEDIAN AGE OF HOUSEHOLDER

54

Index:101

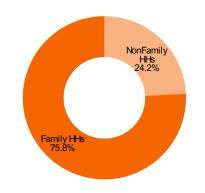
PRESENCE OF CHILDREN*



37.5%

Index: 111

HOUSEHOLD TYPE



HOUSING TENURE



82.9%

Index: 129



17.1%

Rent Index:48

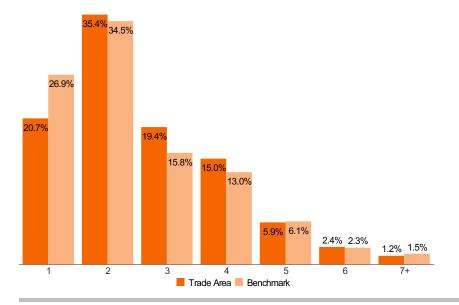
AGE OF HOUSING**



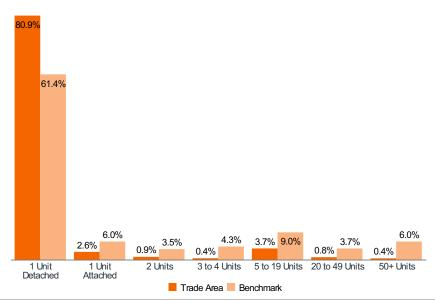
9 - 18 years old

% Comp:28.3 Index:206

HOUSEHOLD SIZE



HOUSING UNITS IN STRUCTURE



Benchmark: USA

© 2023 Claritas, LLC. All rights reserved. Source: ©Claritas, LLC 2023. (https://claritas.easpotlight.com/Spotlight/About/3/2023)

Index Colors:	<80	80 - 110	110+
---------------	-----	----------	------

^{*}Uses the variable "Households with people under age 18"

^{**}Chosen from percent composition ranking

Pop-Facts® Demographics | Affluence & Education



Trade Area: 825 Woodland Circle - 10 mi. Population: 110,925 | Households: 40,890

EDUCATIONAL ATTAINMENT: TOP 2*



31.0%

Index: 115

High School Graduate



24.4%

Index: 122

Some College, No Degree

EDUCATION: HISPANIC/LATINO



0.3%

Index:11

Bachelor's degree or higher

POVERTY STATUS



92.5%

Index:101

At or above poverty

HOUSEHOLD INCOME

(\$)

Median Household Income

\$78,931

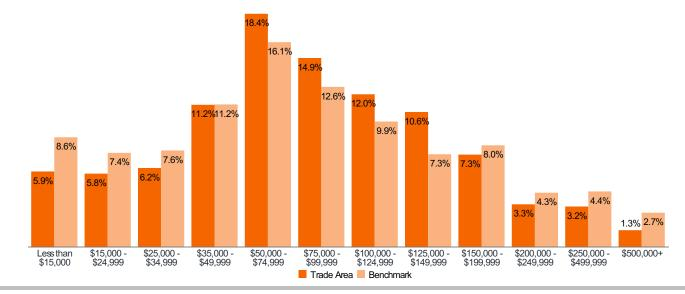
Index:108

Average Household Income

\$99,117

Index:94

HOUSEHOLD INCOME DISTRIBUTION



Benchmark:USA

*Ranked by percent composition

© 2023 Claritas, LLC. All rights reserved. Source: ©Claritas, LLC 2023. (https://claritas.easpotlight.com/Spotlight/About/3/2023)

Index Colors:	<80	80 - 110	110+
IIIUEX COIOIS.	~ 00	00 - 110	110+

Pop-Facts® Demographics | Employment & Occupation



Trade Area: 825 Woodland Circle - 10 mi. Population: 110,925 | Households: 40,890

OCCUPATIONAL CLASS*



White Collar

UNEMPLOYMENT RATE



Percent of civilian labor force unemployed

METHOD OF TRAVEL TO WORK: TOP 2*



87.4%



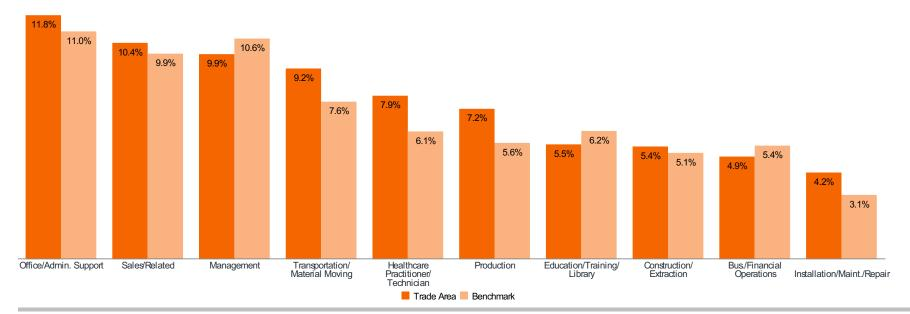
7.8%

Index:88

Travel to work by **Driving Alone**

Travel to work by Carpooling

OCCUPATION: TOP 10*



Benchmark: USA

*Chosen from percent composition ranking

© 2023 Claritas, LLC. All rights reserved. Source: ©Claritas, LLC 2023. (https://claritas.easpotlight.com/Spotlight/About/3/2023)

Index Colors: <80 80 - 110 110+	
---------------------------------	--

Pop-Facts® Demographics | Map



Population: 110,925 | Households: 40,890

Trade Area: 825 Woodland Circle - 10 mi.

Warrior 11 26 Springville 152 Kimberly 411 Morris 75 825 Woodland Circle -10 mi. Gardendale Center Point 53 174 411 79 Trussville Moody Pell City 78 20 Leeds 231 78 Birmingham Sources: Esri, HERE, Garmin, FAO, NOAA, USGS, © OpenStreetMap contributors, and the GIS User Community ©2006-2023 TomTom

Report Details

Name: Executive Dashboard
Date / Time: 5/9/2023 12:30:32 PM

Workspace Vintage: 2023

Trade Area

Name	Level	Geographies
825 Woodland Circle - 5 mi.		N/A
825 Woodland Circle - 10 mi.		N/A
825 Woodland Circle - 15 mi.		NA

Benchmark

Name	Level	Geographies
USA	Entire US	United States

DataSource

Product	Provider	Copyright
Claritas Pop-Facts® Premier 2023	Claritas	©Claritas, LLC 2023
		(https://claritas.easpotlight.com/Spotlight/About