Pop-Facts® Demographics | Population & Race



Trade Area: 670 Park Avenue - 15 mi.

POPULATION

263,726

HOUSEHOLDS

101,052

ETHNICITY



5.4% Index:101

Hispanic/Latino

HISPANIC ORIGIN*



65.5%

Index:108

Mexican

HOME LANGUAGE*

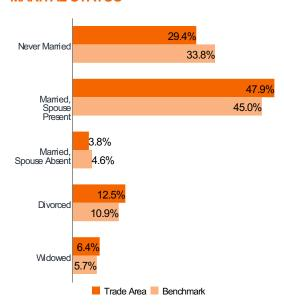


95.6%

Index:122

Only English

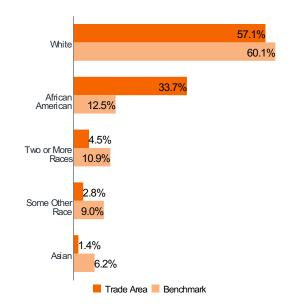
MARITAL STATUS



POPULATION BY AGE

Age	Count	%	Index
0 - 4	16,226	6.2	106
5 - 9	16,717	6.3	106
10 - 14	17,396	6.6	107
15 - 17	10,260	3.9	102
18 - 20	9,158	3.5	85
21 - 24	11,769	4.5	86
25 - 34	34,241	13.0	97
35 - 44	33,496	12.7	98
45 - 54	32,917	12.5	104
55 - 64	34,148	12.9	102
65 - 74	29,184	11.1	104
75 - 84	13,041	4.9	95
85+	5,171	2.0	95

POPULATION BY RACE**



Benchmark:USA

© 2023 Claritas, LLC. All rights reserved. Source: ©Claritas, LLC 2023. (https://claritas.easpotlight.com/Spotlight/About/3/2023)

Index Colors:	<80	80 - 110	110+

^{*}Top variable chosen from percent composition ranking

^{**}Top 5 variables chosen from percent composition ranking

Pop-Facts® Demographics | Housing & Household



Trade Area: 670 Park Avenue - 15 mi. Population: 263,726 | Households: 101,052

MEDIAN AGE OF HOUSEHOLDER

54

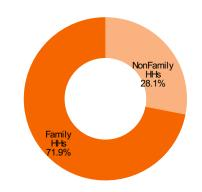
Index:101

PRESENCE OF CHILDREN*



36.2% Index: 107

HOUSEHOLD TYPE



HOUSING TENURE



73.1% Index: 113

Own

26.9%

Rent

Index:76

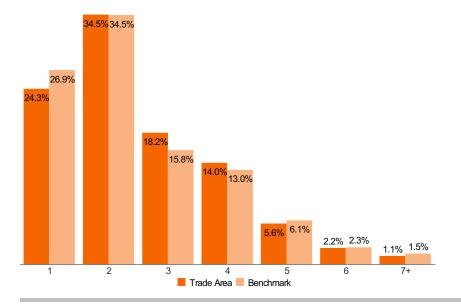
AGE OF HOUSING**



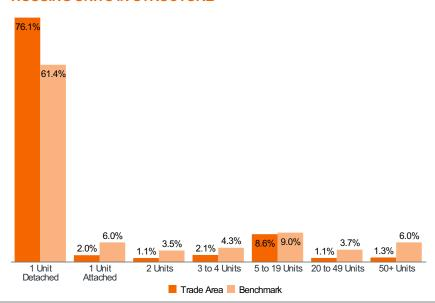
9 - 18 years old

% Comp:18.8 Index:137

HOUSEHOLD SIZE



HOUSING UNITS IN STRUCTURE



Benchmark: USA

© 2023 Claritas, LLC. All rights reserved. Source: @Claritas, LLC 2023. (https://claritas.easpotlight.com/Spotlight/About/3/2023)

Index Colors:	<80	80 - 110	110+
---------------	-----	----------	------

^{*}Uses the variable "Households with people under age 18"

^{**}Chosen from percent composition ranking

Pop-Facts® Demographics | Affluence & Education



Trade Area: 670 Park Avenue - 15 mi. Population: 263,726 | Households: 101,052

EDUCATIONAL ATTAINMENT: TOP 2*



29.6%

Index: 110

High School Graduate



23.3%

Index: 116

Some College, No Degree

EDUCATION: HISPANIC/LATINO



0.6%

Index:20

Bachelor's degree or higher

POVERTY STATUS



89.9%

Index:99

At or above poverty

HOUSEHOLD INCOME

\$

Median Household Income

\$67,591

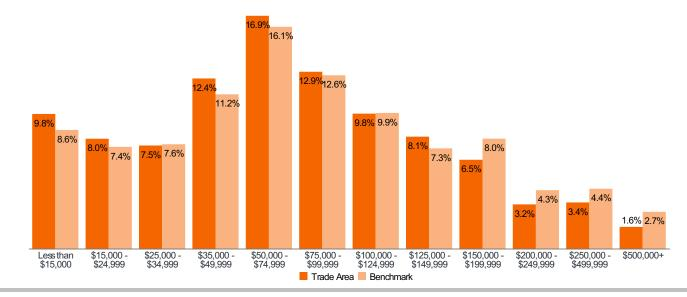
Index:92

Average Household Income

\$92,884

Index:88

HOUSEHOLD INCOME DISTRIBUTION



Benchmark:USA

*Ranked by percent composition

© 2023 Claritas, LLC. All rights reserved. Source: ©Claritas, LLC 2023. (https://claritas.easpotlight.com/Spotlight/About/3/2023)

Index Colors:	<80	80 - 110	110+
IIIUEX COIOIS.	~ 00	00 - 110	110+

Pop-Facts® Demographics | Employment & Occupation



Trade Area: 670 Park Avenue - 15 mi. Population: 263,726 | Households: 101,052

OCCUPATIONAL CLASS*



White Collar

UNEMPLOYMENT RATE



5.4% Index:115

Percent of civilian labor force unemployed

METHOD OF TRAVEL TO WORK: TOP 2*



85.2%

Index:113



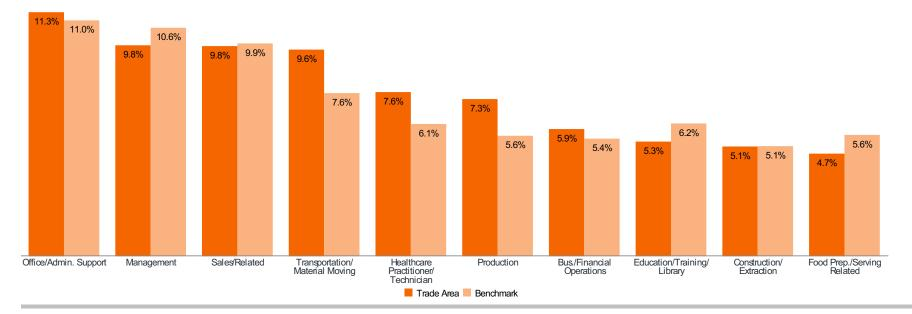
9.0%

Index:102

Travel to work by **Driving Alone**

Travel to work by Carpooling

OCCUPATION: TOP 10*



Benchmark: USA

*Chosen from percent composition ranking

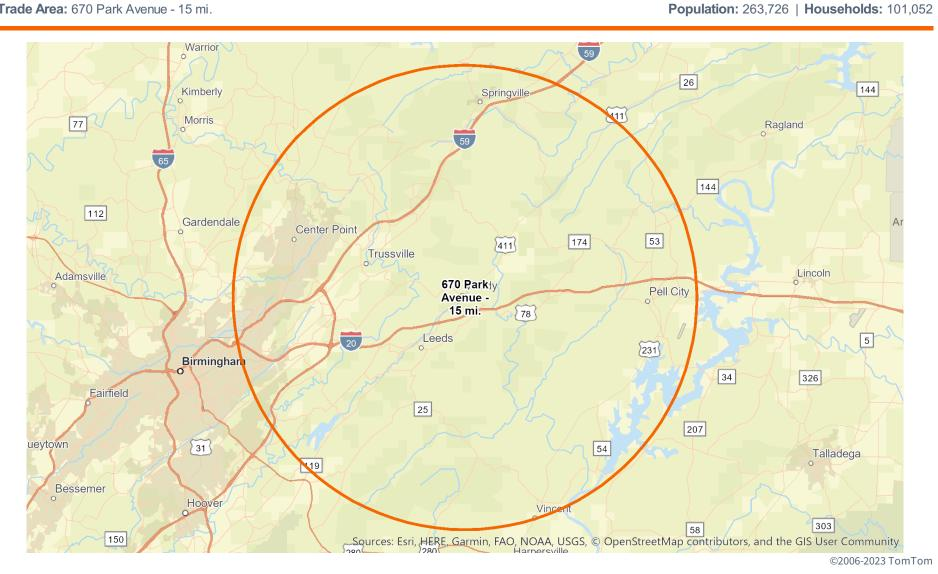
© 2023 Claritas, LLC. All rights reserved. Source: ©Claritas, LLC 2023. (https://claritas.easpotlight.com/Spotlight/About/3/2023)

Index Colors: <80 80 - 110 110+	
---------------------------------	--

Pop-Facts® Demographics | Map



Trade Area: 670 Park Avenue - 15 mi.



Report Details

Name: Executive Dashboard
Date / Time: 5/9/2023 3:17:16 PM

Workspace Vintage: 2023

Trade Area

Name	Level	Geographies
670 Park Avenue - 5 mi.		N/A
670 Park Avenue - 10 mi.		N/A
670 Park Avenue - 15 mi.		N/A

Benchmark

Name	Level	Geographies
USA	Entire US	United States

DataSource

Product	Provider	Copyright
Claritas Pop-Facts® Premier 2023	Claritas	©Claritas, LLC 2023
		(https://claritas.easpotlight.com/Spotlight/About