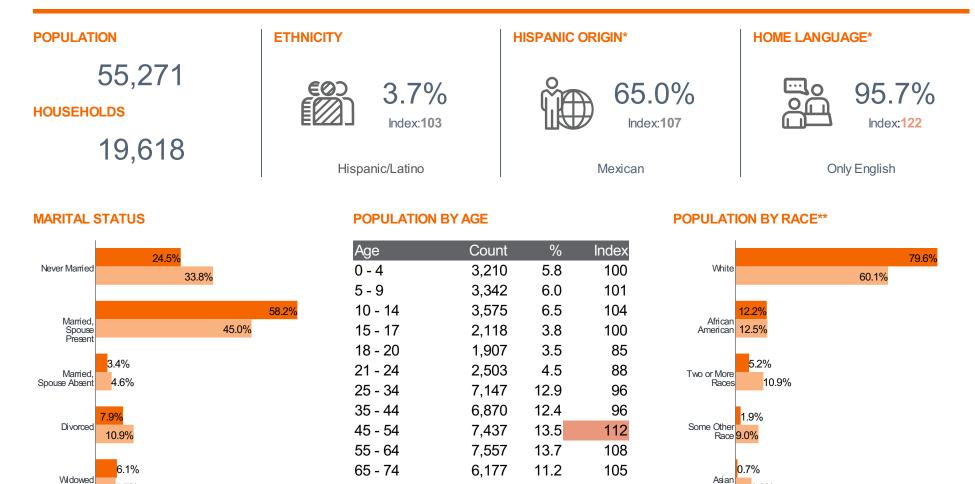
Pop-Facts® Demographics | Population & Race



Trade Area: 160 Walker Drive - 10 mi.



2,692

736

4.9

1.3

93

65

75 - 84

85+

Benchmark:USA

*Top variable chosen from percent composition ranking

5.7%

**Top 5 variables chosen from percent composition ranking

Trade Area Benchmark

© 2023 Claritas, LLC. All rights reserved. Source: ©Claritas, LLC 2023. (https://claritas.easpotlight.com/Spotlight/About/3/2023)

Trade Area Benchmark

6.2%

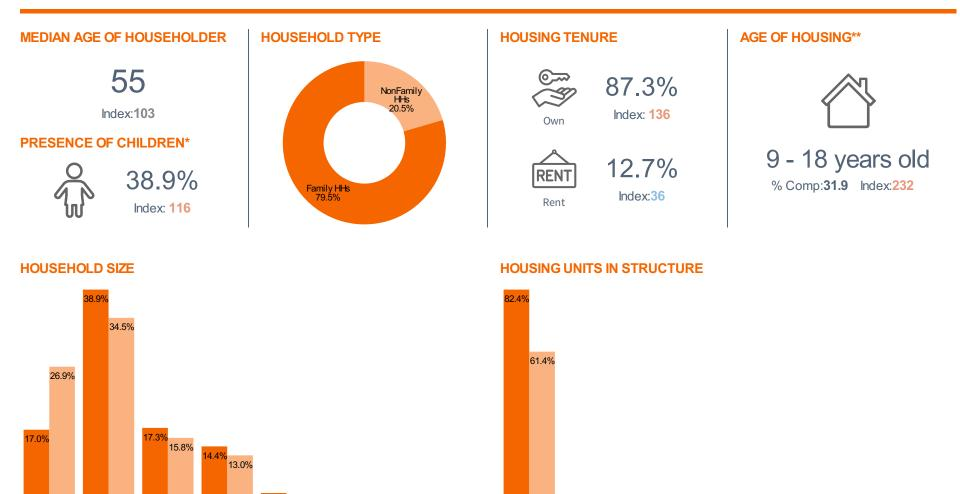
Index Colors:	<80	80 - 110	110+
---------------	-----	----------	------

Pop-Facts® Demographics | Housing & Household



Trade Area: 160 Walker Drive - 10 mi.

Population: 55,271 | Households: 19,618



6.0%

1.0%

1 Unit

Attached

1 Unit

Detached

3.5%

2 Units

0.2%

2.8% 2.3% 2.3% 1.5%

6

7+

6.1%

5

Benchmark: USA

2

*Uses the variable "Households with people under age 18" **Chosen from percent composition ranking

3

4

Trade Area Benchmark

© 2023 Claritas, LLC. All rights reserved. Source: ©Claritas, LLC 2023. (https://claritas.easpotlight.com/Spotlight/About/3/2023)

5 to 19 Units 20 to 49 Units

0.4%

9.0%

0.4%

3.7%

4.3%

3 to 4 Units

Trade Area Benchmark

0.0%

6.0%

0.0%

50+ Units

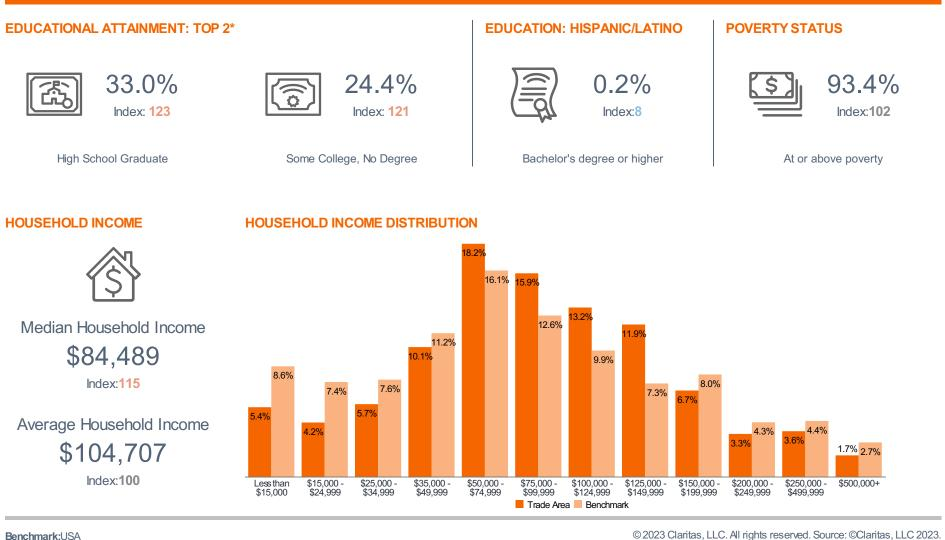
Index Colors:	<80	80 - 110	110+
---------------	-----	----------	------

Pop-Facts® Demographics | Affluence & Education



Trade Area: 160 Walker Drive - 10 mi.

Population: 55,271 | Households: 19,618



*Ranked by percent composition

© 2023 Claritas, LLC. All rights reserved. Source: ©Claritas, LLC 2023. (https://claritas.easpotlight.com/Spotlight/About/3/2023)

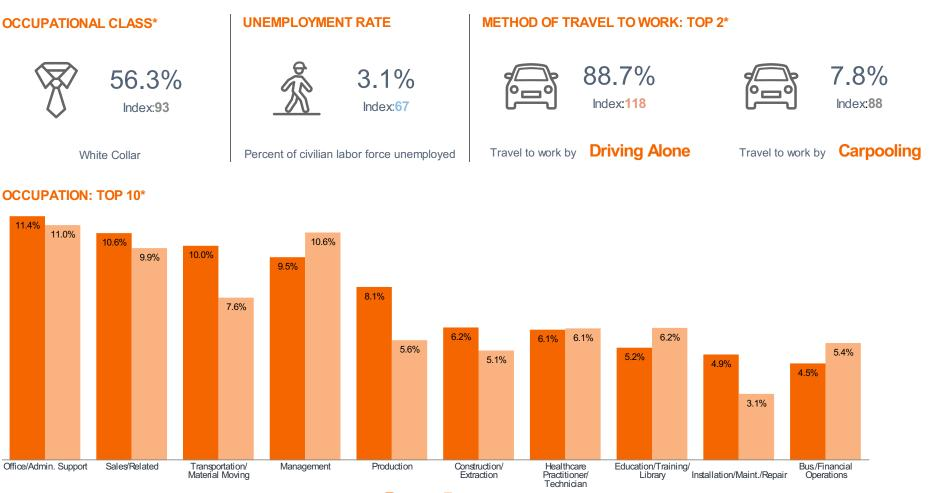
Index Colors:	<80	80 - 110	110+

Pop-Facts® Demographics | Employment & Occupation



Trade Area: 160 Walker Drive - 10 mi.

Population: 55,271 | Households: 19,618



📕 Trade Area 📕 Benchmark

Benchmark: USA

*Chosen from percent composition ranking

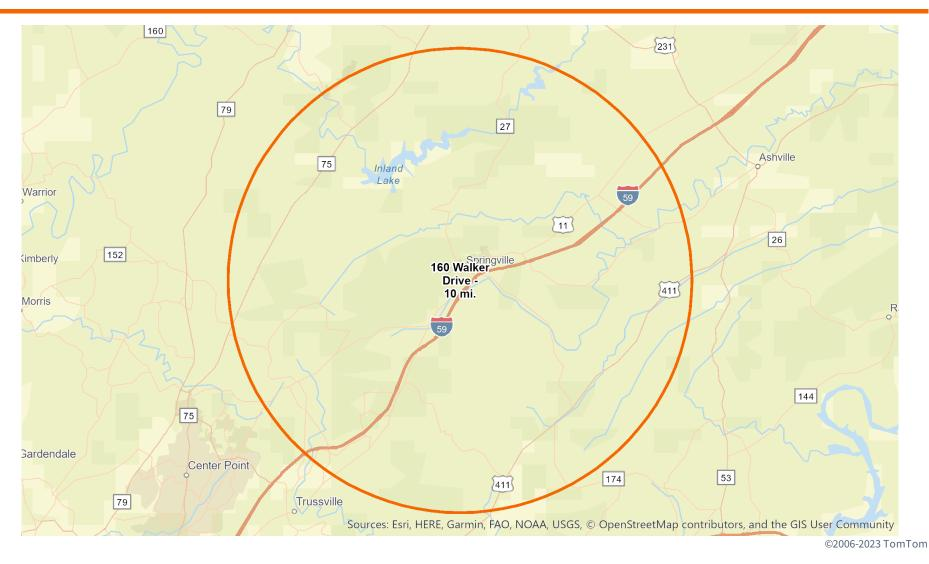
© 2023 Claritas, LLC. All rights reserved. Source: ©Claritas, LLC 2023. (https://claritas.easpotlight.com/Spotlight/About/3/2023)

Index Colors: <80	80 - 110	110+
-------------------	----------	------

Pop-Facts® Demographics | Map

Trade Area: 160 Walker Drive - 10 mi.

Population: 55,271 | Households: 19,618



© 2023 Claritas, LLC. All rights reserved. Source: ©Claritas, LLC 2023. (https://claritas.easpotlight.com/Spotlight/About/3/2023)



Report Details

Name: Date / Time: Workspace Vintage: Executive Dashboard 5/9/2023 3:47:00 PM 2023

Trade Area

Name	Level	Geographies
183 Alabama Street - 5 mi.		N/A
183 Alabama Street - 10 mi.		N/A
183 Alabama Street - 15 mi.		N/A
183 Alabama Street - 5 mi.		N/A
183 Alabama Street - 10 mi.		N/A
183 Alabama Street - 15 mi.		N/A
1905 First Avenue North - 5 mi.		N/A
1905 First Avenue North - 10 mi.		N/A
1905 First Avenue North - 15 mi.		N/A
220 Fredia Street - 5 mi.		N/A
220 Fredia Street - 10 mi.		N/A
220 Fredia Street - 15 mi.		N/A
379 Depot Street - 5 mi.		N/A
379 Depot Street - 10 mi.		N/A
379 Depot Street - 15 mi.		N/A
160 Walker Drive - 5 mi.		N/A
160 Walker Drive - 10 mi.		N/A
160 Walker Drive - 15 mi.		N/A

Benchmark		
Name	Level	Geographies
USA	Entire US	United States

DataSource

Product	Provider	Copyright	
Claritas Pop-Facts® Premier 2023 Claritas		©Claritas, LLC 2023 (https://claritas.easpotlight.com/Spotlight/About	